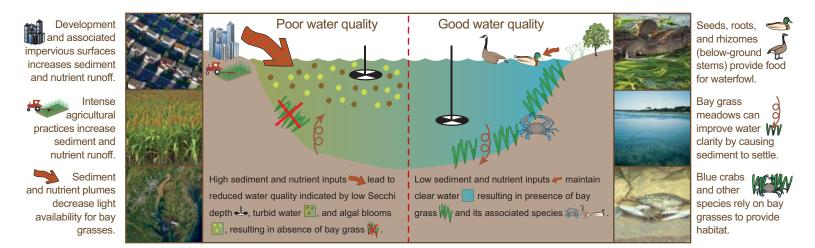
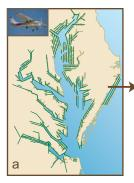
BAY GRASS RESTORATION UN CHESAPEA Ξ R

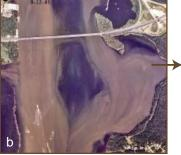
Prepared by the SAV Restoration Workgroup and IAN, August 2005

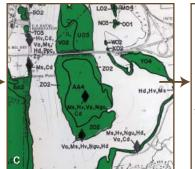
Chesapeake Bay has historically supported extensive bay grass (underwater grasses) meadows (>75,000 ha). However, water quality degradation from increased sediment and nutrient inputs has reduced the areal coverage and depth penetration of bay grasses, with one third of historical distributions remaining (21,648 ha; 1985–2004 mean). Chesapeake Bay underwater grasses are comprised of a variety of freshwater, brackish, and marine species. These various species form different communities, largely related to salinity, which have different environmental factors limiting their effective restoration.



MEASU **ERAGE OF BAY GRASS** G $(\zeta(0))$ N





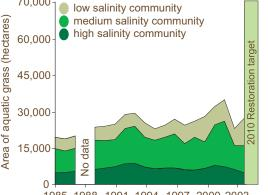




70,000 low salinity community Area of aquatic grass (hectares) medium salinity community high salinity community 60,000 45,000 30.000 data 15,000 å 0 1985 1988 1991 1994 1997 2000 2003

a) Small aircraft fly 173 flightlines around the Bay annually. b) A total of 2,033 photographs are taken at a scale of 1:24,000. c) Bay grass density is estimated from photographs and ground observations (diamonds). d) Bay grass maps are compiled by segment for the whole of Chesapeake Bay. http://www.vims.edu/bio/sav/

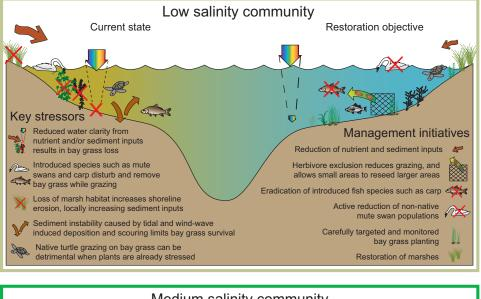
Bay grass coverage and density is assessed annually by the Virginia Institute of Marine Science (VIMS). Accurate annual assessment of the abundance of bay grass within Chesapeake Bay is essential for determining the status and resilience of grass to changes in water quality. The medium salinity community is consistently abundant, however this is predominantly composed of widgeon grass (Ruppia maritima). Widgeon grass is more ephemeral than many other Chesapeake Bay species, and the presence of meadows in this community is therefore highly variable from year to year.

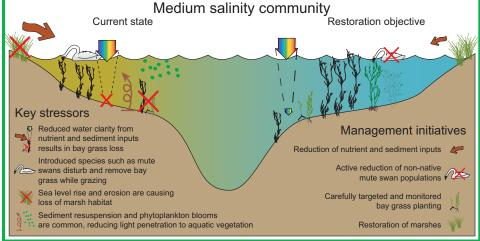


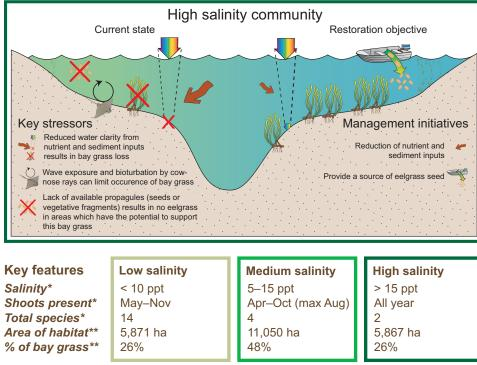
Total area of bay grass in Chesapeake Bav has varied from 16,700-31,000 ha over the past ten years. Although annual

variation in total area occurs, there has been no major directional recovery or further decline in total bay grass area.

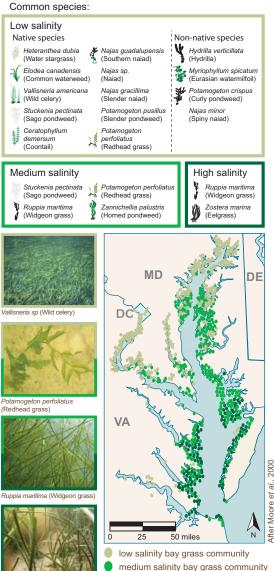
MMUNITY TYPES







*Moore, KA et al., 2000, Estuaries 23(1): 115-127 **data from 1985–2004



high salinity bay grass community

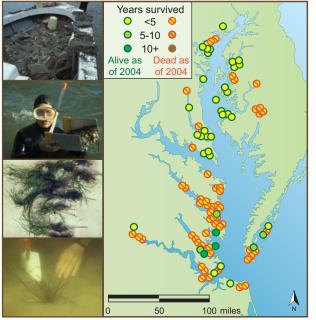
Bay grass communities reflect salinity gradients from north to south in Chesapeake Bay, as well as within the tributaries. The medium salinity community, dominated by widgeon grass, is currently the most abundant bay grass community.

Chesapeake Bay is the longest estuary in the world with freshwater input from a large watershed and seawater exchange in the south of the Bay. The resulting salinity gradient is reflected in the major bay grass communities, which can be defined as low, medium, and high salinity communities. There are approximately 17 species of underwater bay grass within Chesapeake Bay, and the different species display a wide variety of reproductive and survival strategies. The low salinity species mostly spread via asexual fragmentation, medium salinity by vegetative growth as well as sexual seed production, while the high salinity eelgrass relies almost exclusively on sexual seed production.

RESTORATION

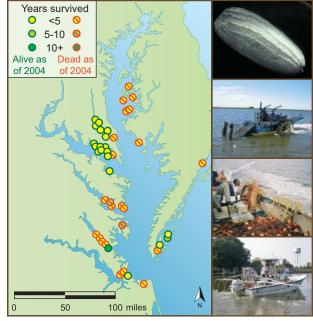
An intensive effort has been undertaken to actively restore bay grass to Chesapeake Bay by transplanting adult shoots or planting seeds. With a few exceptions, such as some sites in the York River, these efforts have achieved limited long-term establishment of new bay grass meadows. In contrast, moderate improvement in water quality in tributaries such as the Potomac River have led to large-scale natural recovery in bay grass growth and establishment. Restoration techniques are labor-intensive, tedious, have potential donor bed impacts, and currently can only plant relatively small areas. The figures below show results of restoration efforts by the Virginia Institute of Marine Science (VIMS), Maryland Department of Natural Resources (MD DNR), and Chesapeake Bay Foundation (CBF) between 1979 and 2004. Regardless of whether adult shoots or seeds were used in active restoration, most transplants survived for less than five years.

Restoration using adult shoots



Adult plants are harvested from natural donor beds and are either transported with intact sediment directly to restoration sites, sorted into individual shoots and planted by hand, or grown indoors from seeds, cuttings, or winter buds before transplanting at a later date.

Restoration using seeds



Mature eelgrass seeds are roughly 3.5 mm long and are harvested by hand or mechanically, collecting the reproductive shoots from mature beds. These shoots can be placed into mesh bags and left for the seeds to drop, or the seeds are removed from the shoots and then seeds dispersed from a boat.

Eelgrass transplants have survived for over a decade in the York River at VIMS



In some cases long-term survival and meadow expansion has occurred after replanting, which shows the importance of careful site selection when actively restoring bay grass meadows.

Large areas of bay grasses have recovered naturally

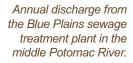
Improvements in water quality can lead to recovery of bay grass without the need for active restoration. In the middle Potomac River, bay grass increased in area by some 1,500 ha between 1980 and 1997. During this period, the annual discharge of total nitrogen from one of the major sewage treatment plants into this section of the river was reduced by nearly half. In 1990, coverage of Hydrilla, an exotic species, expanded and became the dominant species, however native species have been colonizing among the Hydrilla in recent years.

DATA

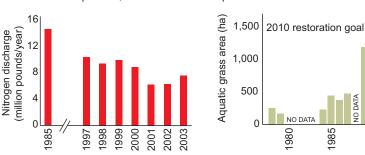
066

995

2000



Sources: MD DNR Metropolitan Washington Council of Governments



Area of bay grass in the middle Potomac River

ESTORATION TARGETING

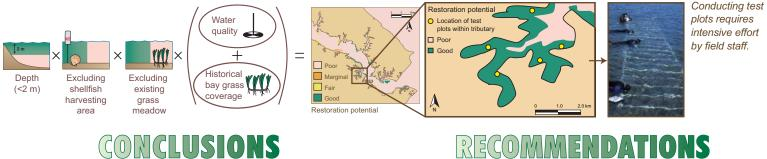
To improve potential success of restoration efforts, the Maryland Department of Natural Resources has developed a bay grass restoration targeting model for identifying potential restoration locations within a region (tens of square kilometers) of Chesapeake Bay. Test plots are required within these regions to determine specific sites (hundreds of square meters) with the best restoration potential.

Model: Choose a tributary/bay

The restoration targeting model currently uses interpolated water quality, historical bay grass distribution, depth, and areas free from clam dredging. It identifies promising shallow areas for grass planting where water quality is adequate for grass growth but no grasses are currently present, especially where grasses grew in the past. Areas with clam dredging are avoided. Extra data that may improve the accuracy of the model include measurements of sediment slope and sediment type, as well as modeled data of wave exposure.

Site-specific: Choose locations within tributary/bay

The model provides the general region of a tributary or bay that has good potential for successful restoration of bay grass. However, site-specific targeting is essential to determine exact locations for restoration efforts and the recommended method is the use of test plots within the tributary or bay recommended by the model.



RECOMMENDAT

Where good water quality occurs, targeted local restoration efforts are valuable.

Natural recovery of bay grasses has occurred where water quality has improved.

Seed and shoot transplanting is sometimes successful, but less than 10% of the transplants survive more than five years.

Underwater bay grass communities are widespread in Chesapeake Bay. They are also ephemeral and coverage is greatly reduced from historical distributions.

Acknowledgements



Scott Marion Ken Moore

Tim Carruthers Robert Orth William Dennison Dave Wilcox Katia Englehardt Michael Kemp Evamaria Koch Laura Murray Court Stevenson

Walter Boynton

Michael Williams



Dave Goshorn Lee Karrh Mike Navlor Tom Parham



Julie Baldizar Nancy Rybicki



Peter Bergstrom Ben Longstaff

Improve water quality by reducing sediment and nutrient inputs, thereby promoting natural restoration of bay grasses in Chesapeake Bay.

Continue annual bay grass mapping to quantify natural recovery events.

Due to limited long-term survival, restoration projects must include long-term monitoring. In addition, improved targeting of restoration techniques and sites is essential.

Increase our understanding of variability and recovery of bay grass communities through targeted scientific research.

References:

Carter. V et al., 1994. Estuaries 17: 417-426 Kilgore, KJ et al., 1989. Fisheries Management 9: 101-111 Moore, KA et al., 2000. Estuaries 23(1): 115-127 Orth, RJ & Moore, KA, 1986. Aquatic Botany 24: 335-341 Stevenson, JC et al., 1993. Estuaries 16: 346-361

Photographs courtesy of:

VIMS: http://www.vims.edu/bio/sav/ IAN: http://www.ian.umces.edu

Robert Orth, Adrian Jones, Damon Delistraty, Ralph Adkins, Evamaria Koch, Chris Gregerson, MODIS, and the Maryland Department of Natural Resources.



University of Maryland CENTER FOR ENVIRONMENTAL SCIENCE http://www.umces.edu

SCIENCE COMMUNICATION

FURTHER INFORMATION

Bill Dennison: dennison@umces.edu Graphics, layout, and design by Tim Carruthers & Tracey Saxby

MD DNR: http://www.dnr.state.md.us/bay/sav/restoration.asp



Rinted on 100% recycled paper